



Views of the driveway crossover and layback servicing 187 Allambie Road, Allambie Heights.







30m Views of the driveway crossover showing crack damage and potholes throughout.

Views of the driveway crossover showing crack damage and potholes throughout.



Views of the driveway crossover showing crack damage and potholes throughout.





Views of the driveway crossover showing crack damage and potholes throughout.



40m View of the footpath looking north.



Condition Report View of the footpath looking north. 45m View of the footpath looking north. 50m





52m Views of the street signs.


























The following inspection is of the road surface, kerb and gutter to the west side of Allambie Road starting at Arnhem Road and finishing at Sunlea Place, Allambie Heights.




General views of the road surface, kerb and gutter at the start point.


Various cracks noted to the kerb and gutter at the start point.



General views of the road surface, kerb and gutter. NSW COLERAMENT NSW.




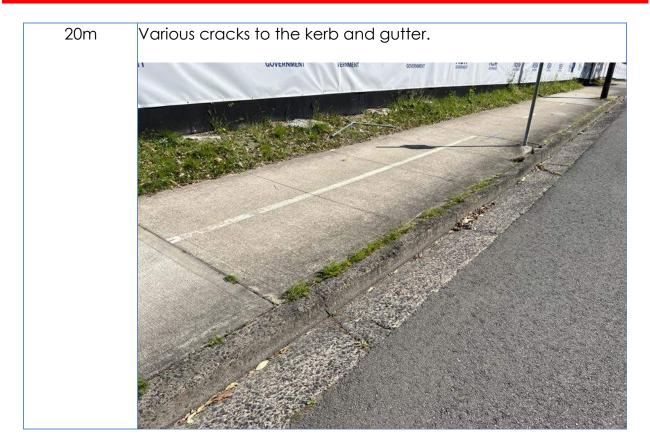




















General views of the road surface, kerb and gutter. NSW GOVERNMENT NSW GOVERNMENT