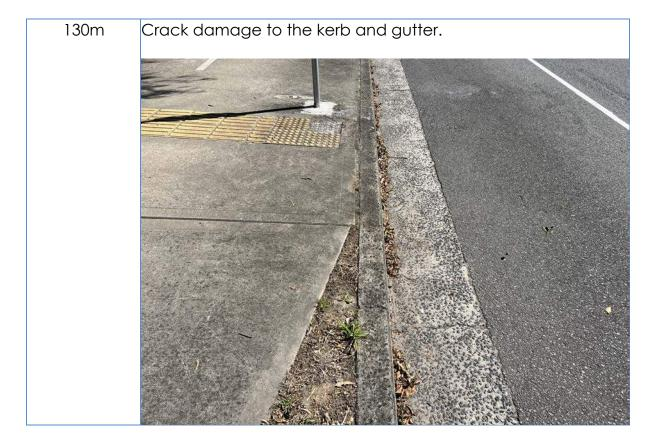
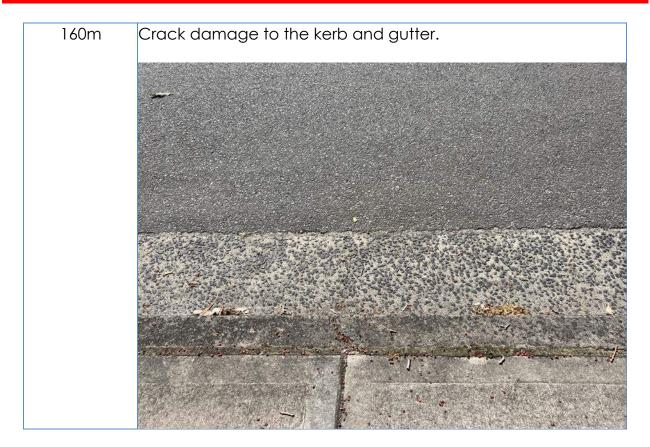




Crack damage to the kerb and gutter.



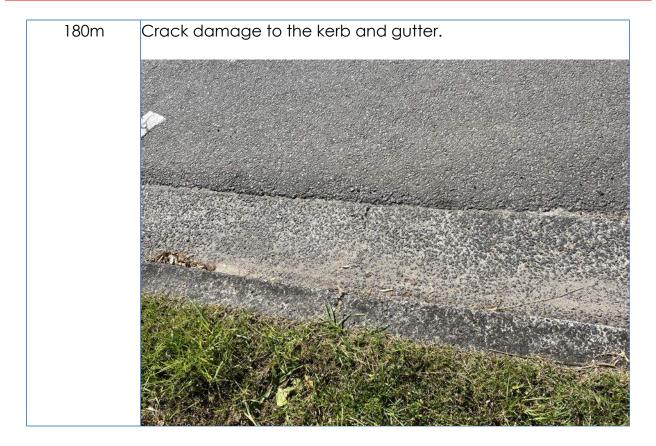








Crack damage noted to the kerb and gutter.





General views of the road surface, kerb and gutter at the end point.







The following inspection is of the footpath and Council strip to the eastern side of Allambie Road starting at the intersection of Aquatic Drive and Allambie Road and heading in a southerly direction towards the end point at Arnhem Road, Allambie Heights.



Om General view of the footpath and Council strip looking from the starting point at the intersection of Allambie Road and Aquatic Drive, Allambie heights.



3m View of the inspection lid to the Council strip.



10m General view of the footpath and Council strip.



Views of the services and inspection lids adjoining the footpath.





Views of the services and inspection lids adjoining the footpath.





Views of the services and inspection lids adjoining the footpath.



